

4) South Atlantic Ocean

## **Question Paper** Set-II

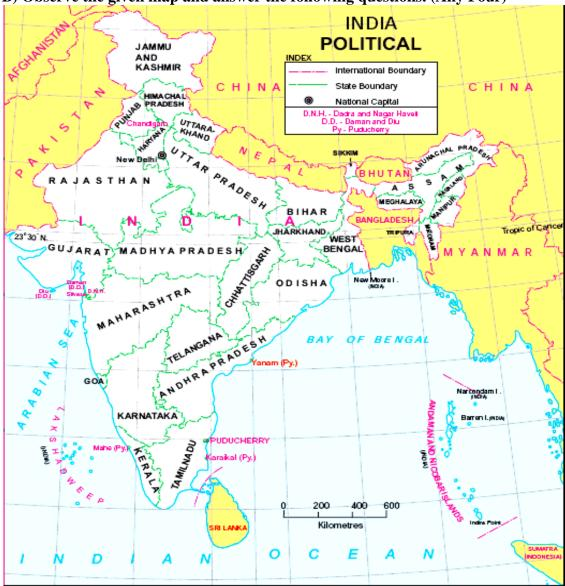
**Std.** – **10**<sup>th</sup> **EM** Subject - Geography



Time: 2 Hrs. Marks: 40 Q.1 Choose the correct alternative and write the complete statement. 4 1) A city that attracts a lot of tourists is .......... a) Brasilia b) Manaus c) Panta de Seixas d) Rio de Janerio The Delta of Ganga-Brahmaputra system is called the..... 2) a) Sunderbans b) Parnaiba c) Amazon d) Marajo 3) The Climate found near the Tropic of Capricorn is .......... a) hot b) humid c) temperate d) cold 4) Nucleated settlements are found throughout the plateau region of ...... valley. a) Tapi b) Godavari c) Narmada d) Krishna Match the following. Q.24 Column 'A' Column 'B' 1) Himalayan Forests **Brazilian Highlands** a) Moderately Populated 2) Temperate Forests b) Very Sparsely Populated 3) Highlands c) **4**) Amazon basin Neem d) Teak e) Q.3 Answer in one sentence each. (Any Four) 4 1) Which country is known as the 'Coffee Pot' of the world? 2) Which line is the reference for Brazilian timing in different time zones? 3) Where is the Barren Island located? 4) Who were the early settlers in Brazil? 5) What is Agrarian economy? Q.4 A) Show the following in the outline map of Brazil. Make proper index. (Any Four) 4 3) Amazon River Basin 1) Rio de Janeiro 2) Amapa 5) Capital of Brazil

6) Amazonas

B) Observe the given map and answer the following questions. (Any Four)



- 1) How Many States does India Have?
- 2) How Many Union territories does India have?
- 3) Name the two island groups that are a part of India.
- 4) Name any two neighboring countries to the East of India.
- 5) Name any two neighboring countries to the North of India.
- 6) Name the neighboring country and water body to the South of India.

### Q.5 Give geographical reasons. (Any Two)

- 1) Eco tourism is being developed more in Brazil.
- 2) Per Capita land availability is more in Brazil as compared to India.
- 3) A wide variety of species of insects is found in Brazil.
- 4) Urbanization is increasing rapidly in India.

# Q.6 A) Use the table given below to draw a line graph and answer the following question. (Use proper scale)

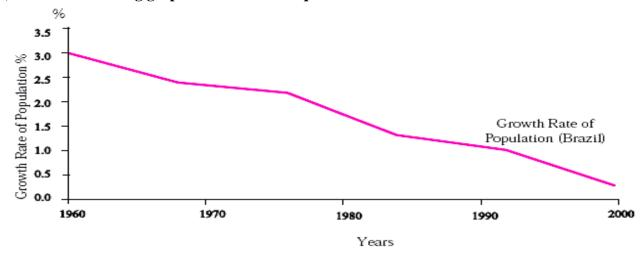
Trend of urbanisation in India						
Year	1961	1971	1981	1991	2001	2011
Percentage	18.0	18.2	23.3	25.7	27.8	31.2

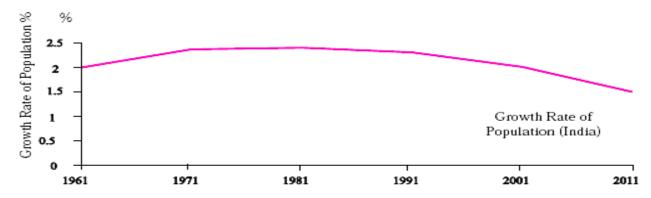
- 1) What is the percentage of urbanisation in 1961?
- 2) In which decade was urbanisation the highest?
- 3) In which decade was the growth of urbanisation lowest?

6

6

### B) Read the following graph and answer the questions.





- 1) What was the percentage population growth rate of India and Brazil in the year 1961?
- 2) What is significant about the year 1971 in the population growth rate of India?
- 3) Since which year the population growth rate has been declining in India?
- 4) In which decade year the population growth has declined considerably in Brazil?
- 5) What is the population growth rate in India in the year 2001?
- 6) Which decade has recorded the lowest population growth rate and what is the percentage growth rate in that year?

### Q.7 Answer in detail. (Any two)

- 1) What measures are being taken to control pollution in the rivers of India?
- 2) Explain the importance of the Himalayas and the Indian Ocean with respect to the climate of India.
- 3) How will you manage the litter during the field visit?

6

8